International Workshop on Integrating Geospatial and Statistical Information 9-12 June 2014, Beijing China



SINGAPORE LAND AUTHORITY

Seeing Statistics Through Lens of a Map



Length of Land Boundaries Border Countries by Country, ChartsBin.com, viewed 28th May, 2014

Ng Siau Yong, Director Jonathan Goh, Principal Geospatial Consultant GeoSpatial Division, Singapore Land Authority

Copyright © 2014, Singapore Land Authority, All Rights Reserved



Synergistic Data

SG • SPACE

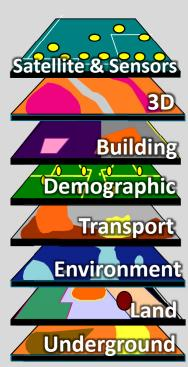




Synergistic Data

SG • SPACE







Extensive collection of GeoSpatial information



Platforms for data sharing,
analysis and solution
generation



Geo-Government

SG • SPACE

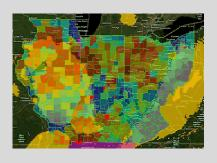
Stakeholders

Ministries & Agencies

Outcomes

- Enhance Public Sector Service Delivery
- Support Policy and Decision Making

1. Build Geospatial Competency within and across public sector





Geo Fund US\$5.3mil

Worth of projects

17 Projects Awarded

- 36 Geo-Analytics Collaboration
- 28 Agencies

2. Facilitate multi/inter-agency data sharing, visualisation and geo-analytics



>4 Communities



Geo-People

SG • SPACE

Stakeholders

Public, NGOs & Researchers

Outcomes

- Develop nationwide geospatial capability
- Increase Geospatial literacy

1. Nurture Geo-talent



Singapore Geospatial Scholarship & Competency Framework

2. Enhance Public Geo-literacy





31 Geo-Events

>3000 Attendees



Geo-Economy

SG • SPACE

Stakeholders

Geospatial Industry, Retail, Logistics Manufacturing

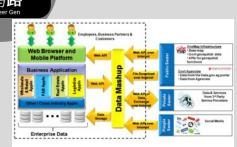
Outcomes

- Grow Geospatial Industry in Singapore
- Support
 Singapore's key economic drivers

1. Foster Private-Sector Innovation



USD \$40K Seed Funding



i-Singapore Programme



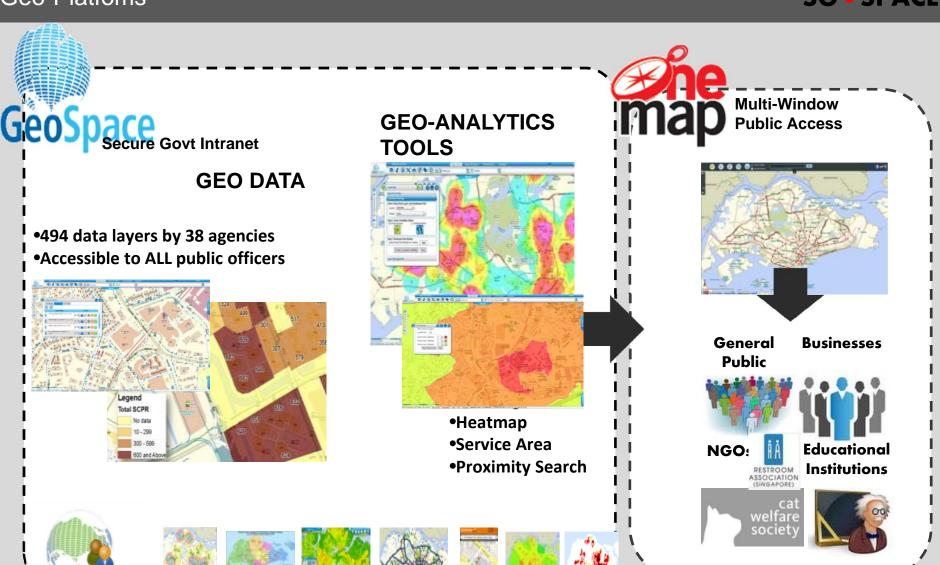
2. New Geospatial
Technologies to Support
Next Wave of Economic
Development



Geo-Platfoms

7 Geo Communi

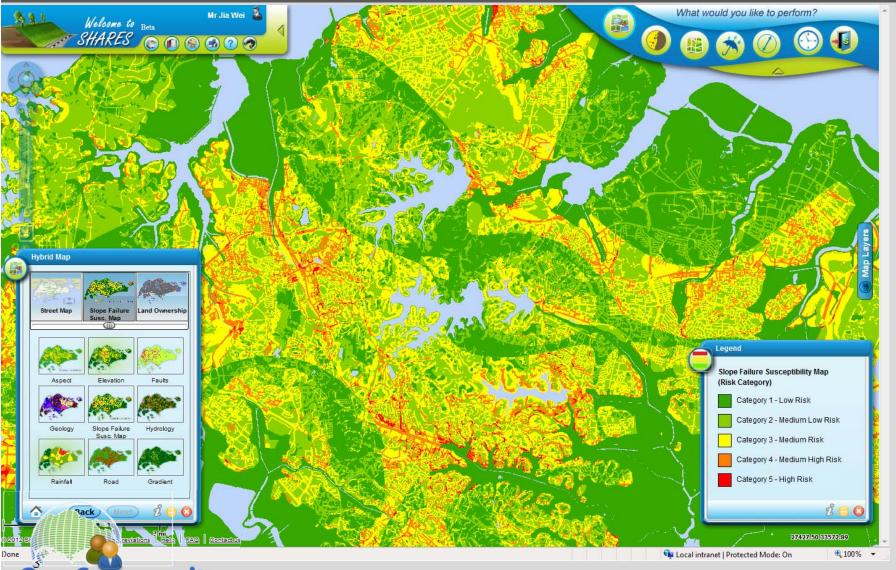
SG • SPACE





Geo-Platfoms → GeoCommunities

SG • SPACE





Geo-Platfoms → OneMap

SG • SPACE



Map Portal for Public Sector Data

- •88 Participating Agencies
- •37 Contributing Agencies
- •81 Data Themes
- •42 Web Services



Building names, transport network and points of interest



Hybrid Map Toggle between 2 base maps



Electoral Division Electoral boundaries



Land Lot Cadastral boundaries and lot numbers



Master Plan 2008 Designated uses of land



Parks and Waterbodies Plan Existing and proposed green spaces and waterbodies



Community Use Sites

Popular themes available:

- Child Care Services
- Dengue Clusters

by SLA and HDB

- Hawker Centres
- Hotels

Community Clubs by PA

- Kindergartens
- Parks
- Sport Centres
- Tourist Attractions



TrafficQuery

Live traffic information



PropertyPrices

HDB and private property prices



BusRouteExplorer

Bus routes and services



BizQuery

egistered businesses



LandQuery

Land parcel ownership



PopulationQuery

Statistical data of the Singapore population



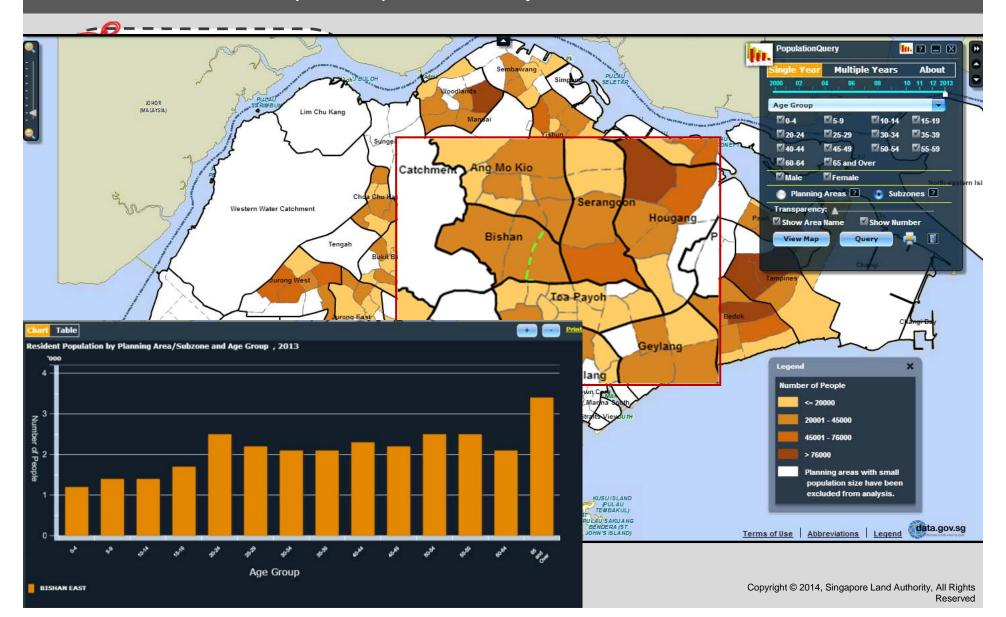
RentalQuery

HDB and private rental prices

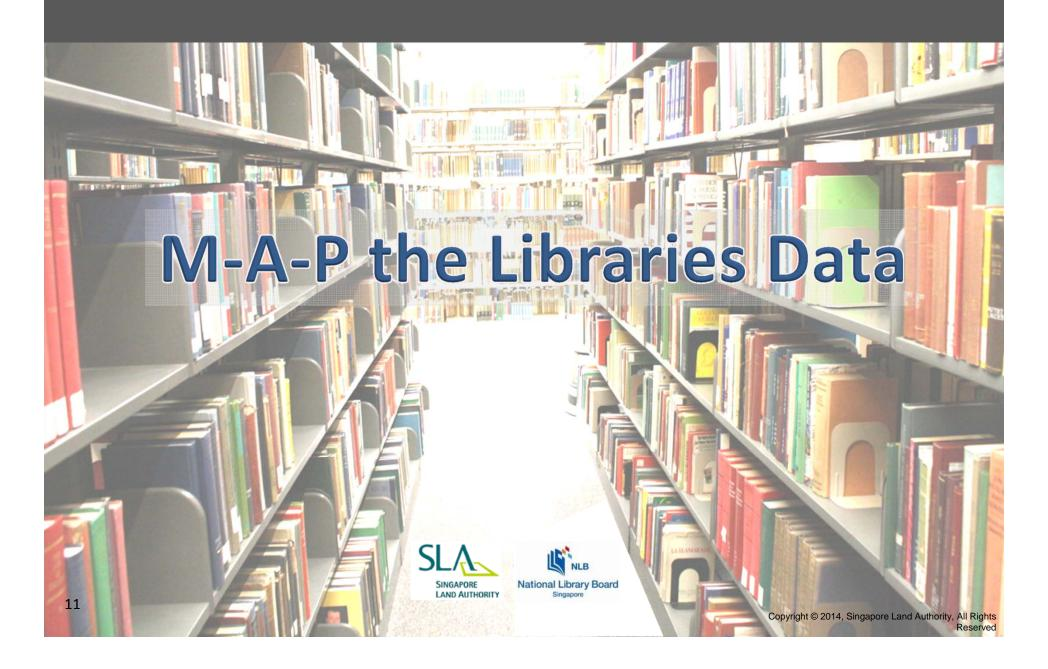


Geo-Platfoms → OneMap → Population Query

SG • SPACE







Quick Facts about National Library Board of Singapore

Libraries

1 National Librariy25 Public Libraries,Other Libraries

Membership

More than 2m members

Visits

More than 36m visits

Loans

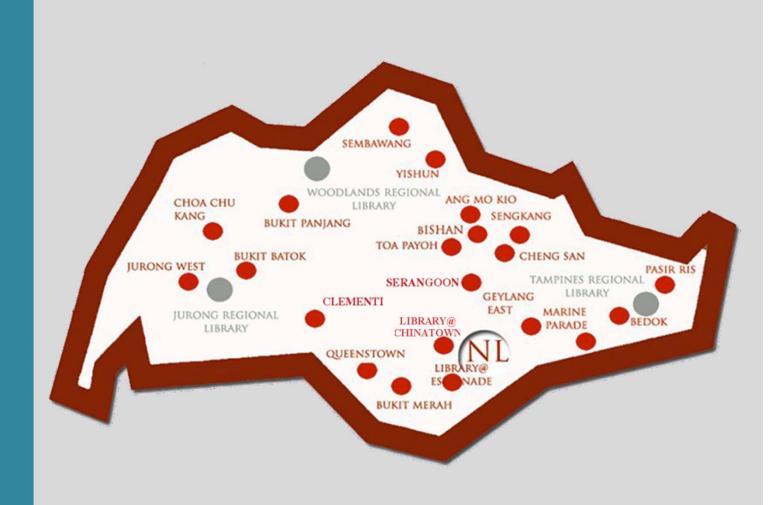
More than 30m loans

Collection

More than **1.5m** titles More than **8m** items

Online Usage

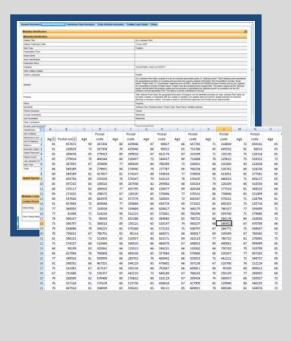
Digital User Visits: > 8.1m e-Retrievals: > 47.4m



Using GIS to M-A-P Libraries Data

40 million rows of data

- 30,000,000 loans
- 8,000,000 titles
- 2,000,000 members



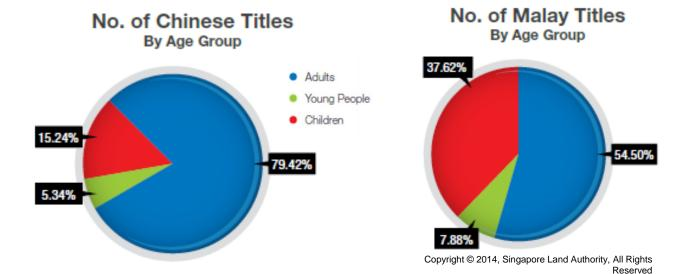
Notes	FY2009	FY2010
	1,428,132	1,308,939
	2,097,912	2,133,587
	2,281,356	2,097,573
	1,150,550	1,122,371
	874,836	829,236
	1,216,707	1,213,891
	Notes	1,428,132 2,097,912 2,281,356 1,150,550 874,836

Cumulative Loan Statistics

FY07



28,630,865



Using GIS to M-A-P Libraries Data

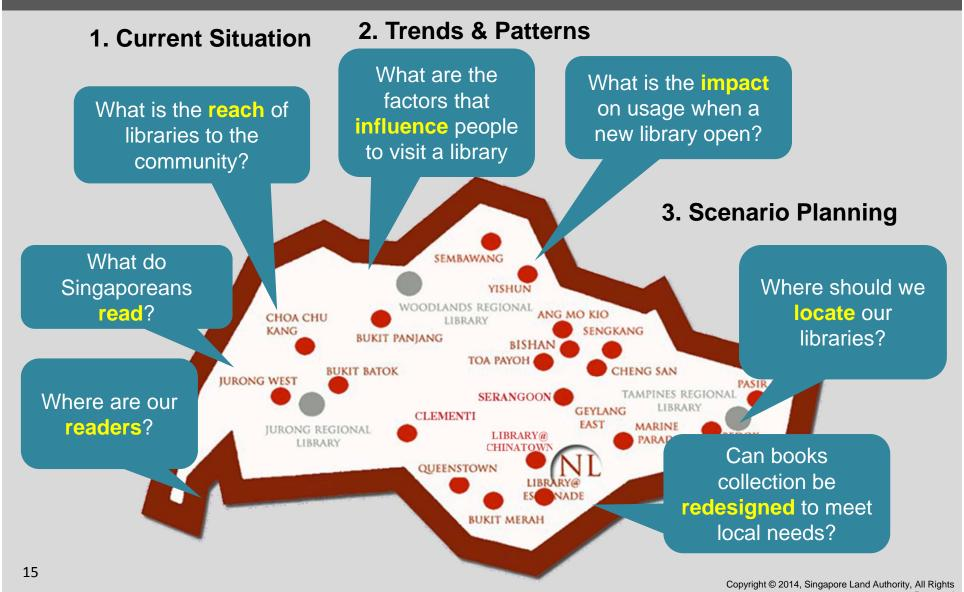




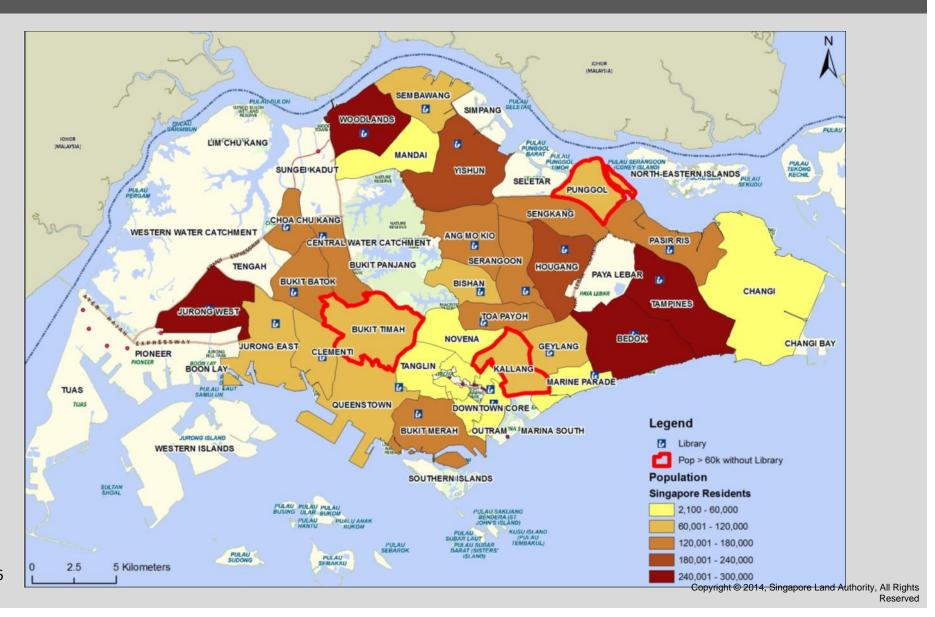
Other Agency Sources



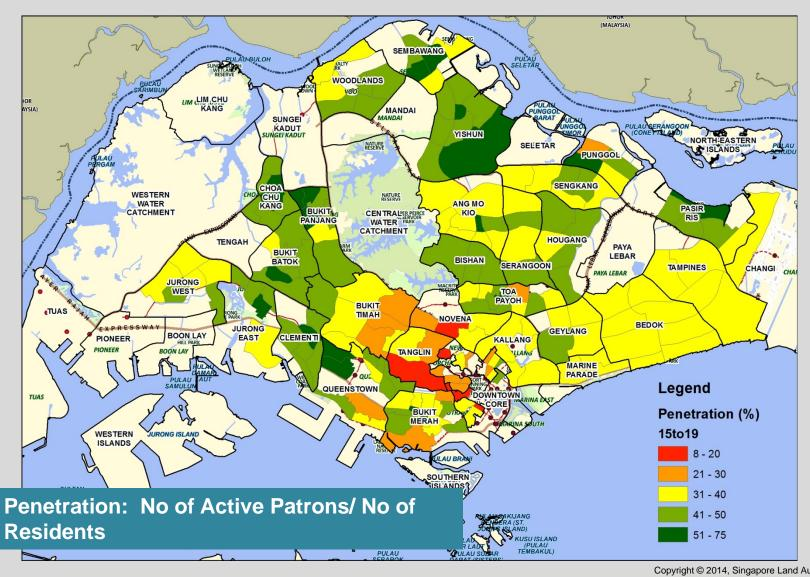
Scope of Analysis



Where are Our Libraries Located?

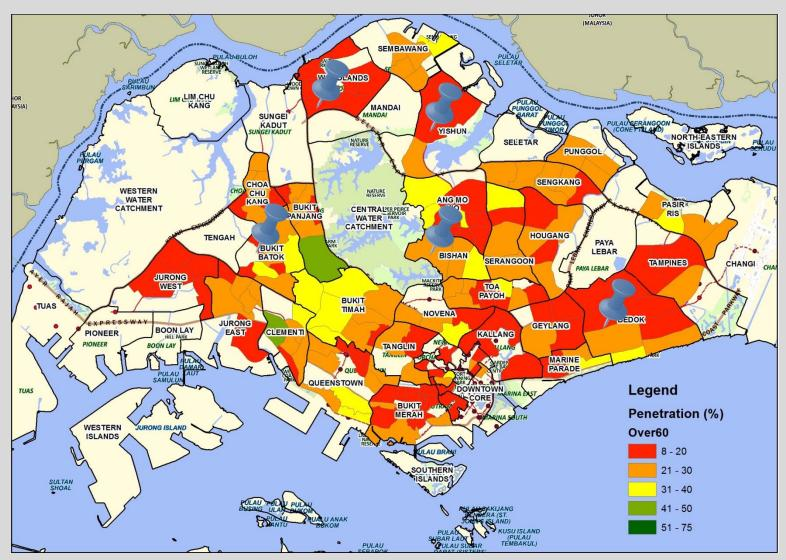


Library Membership Penetration (Teens)

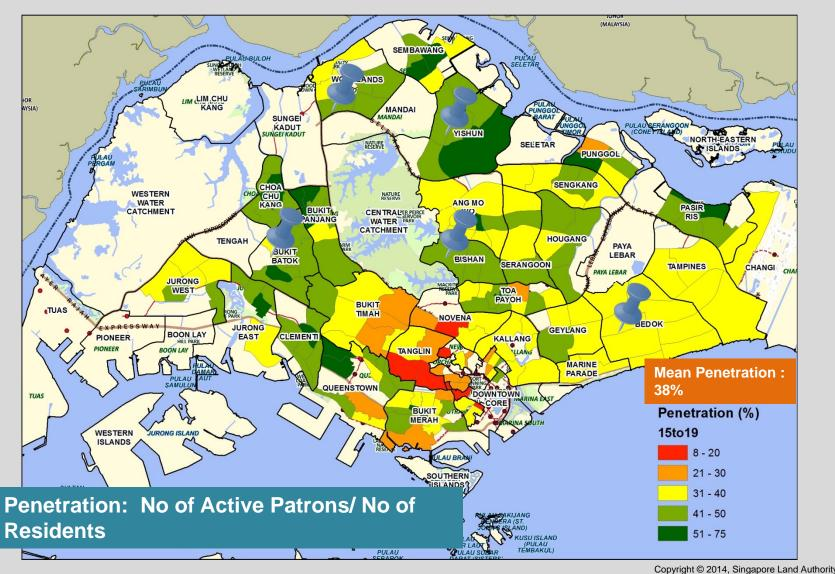


17

Library Membership Penetration (Seniors)

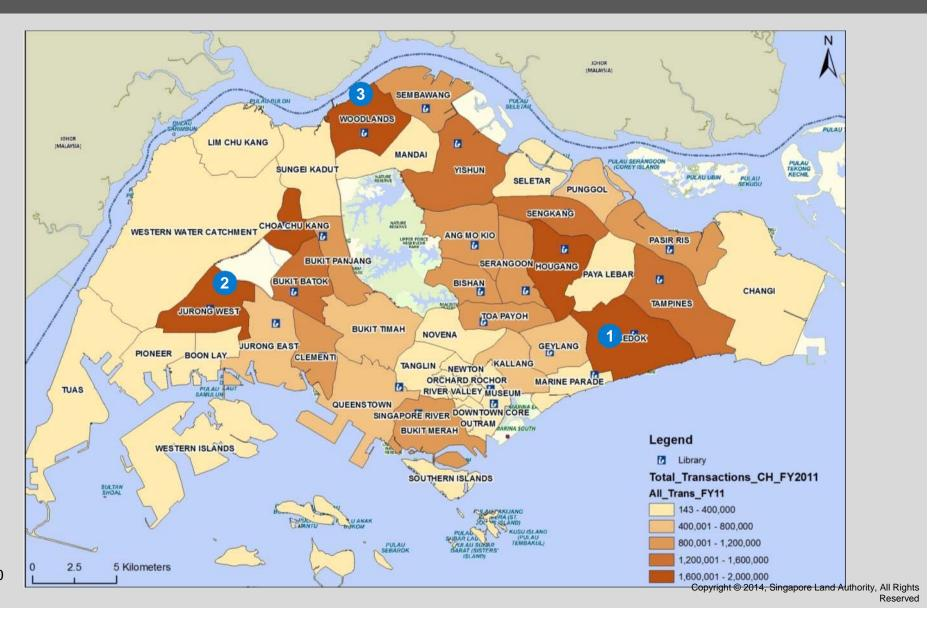


Library Membership Penetration (Teens)

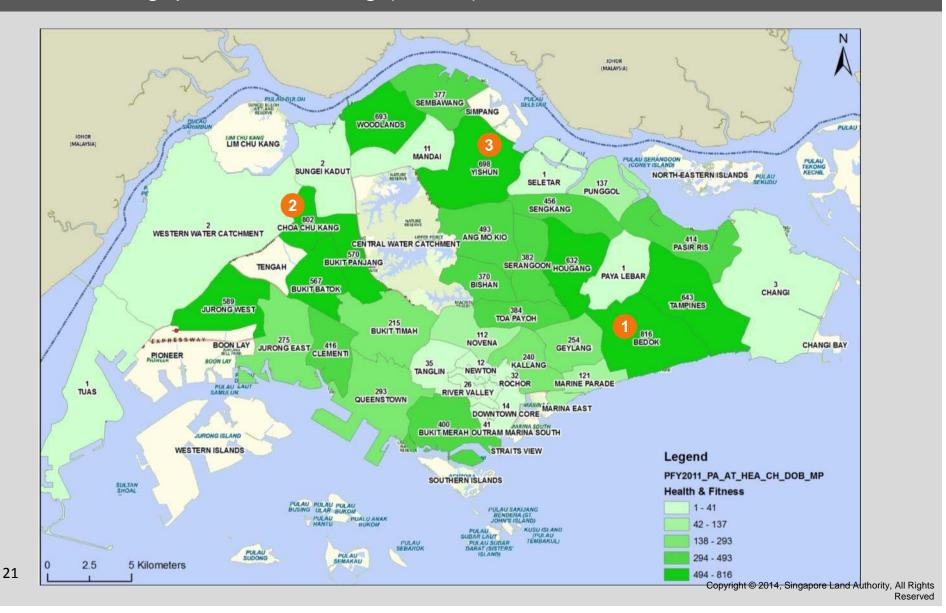


19

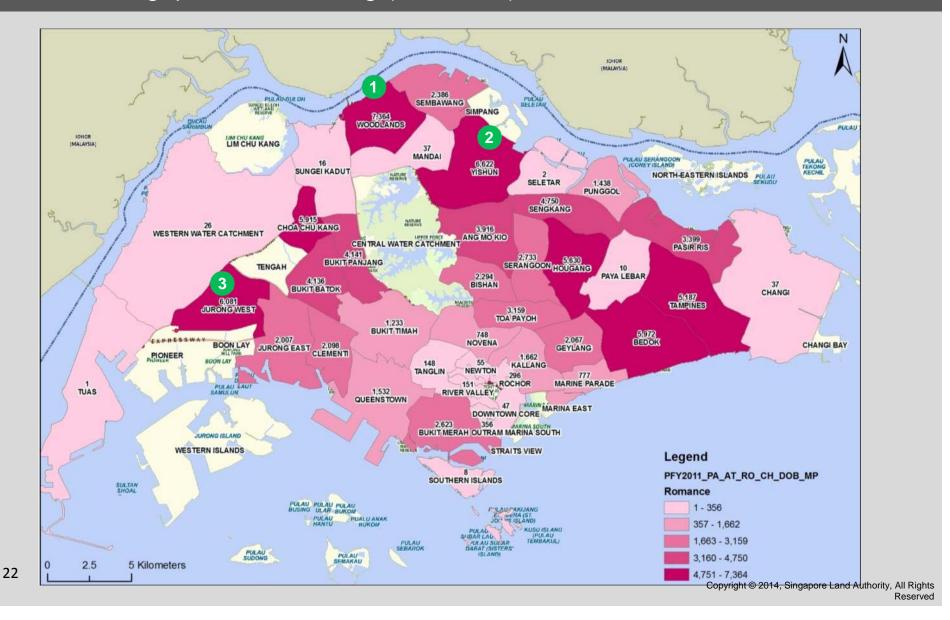
Where are Our Readers?



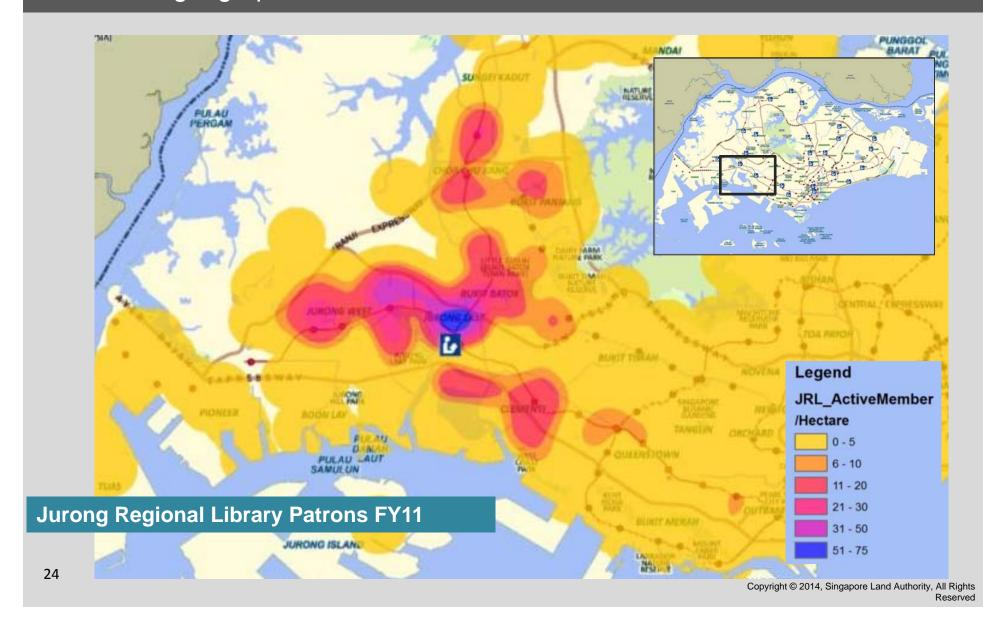
What are Singaporeans Reading (Health)?

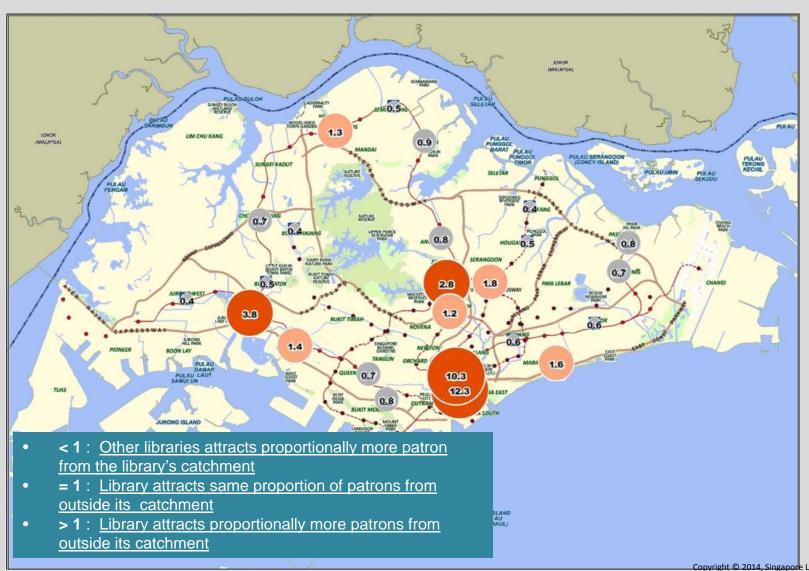


What are Singaporeans Reading (Romance)?





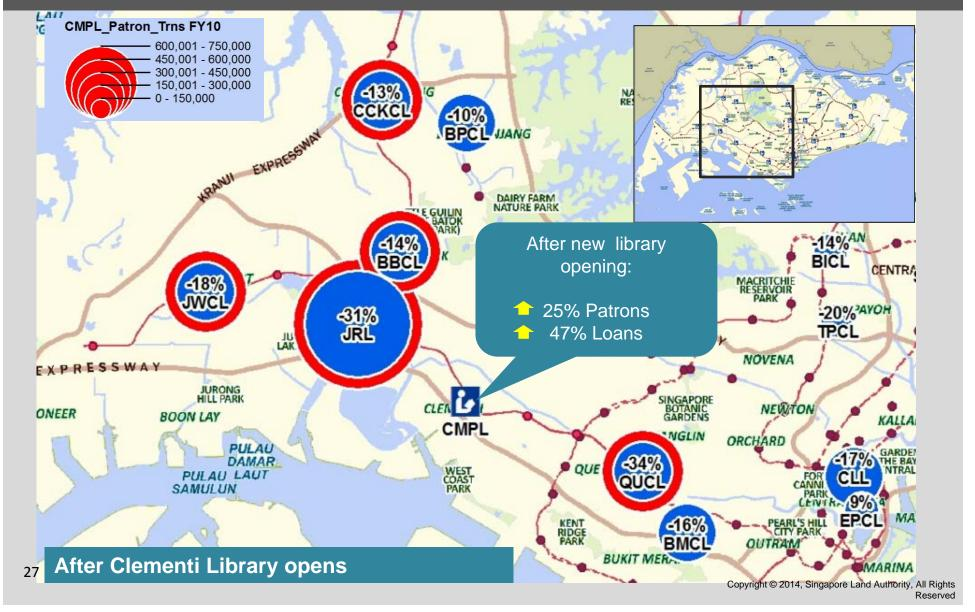




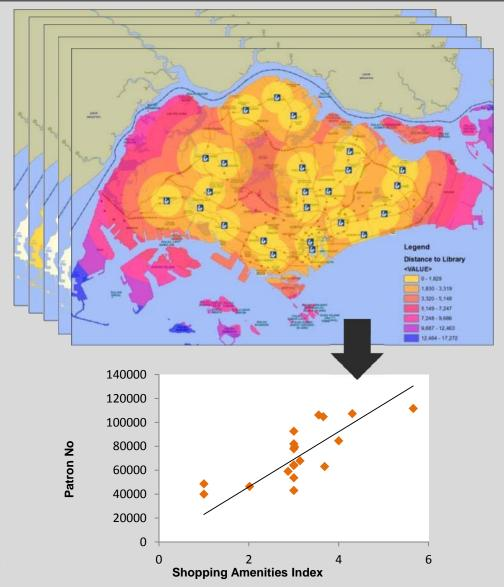
New Library Impact Analysis



New Library Impact Analysis



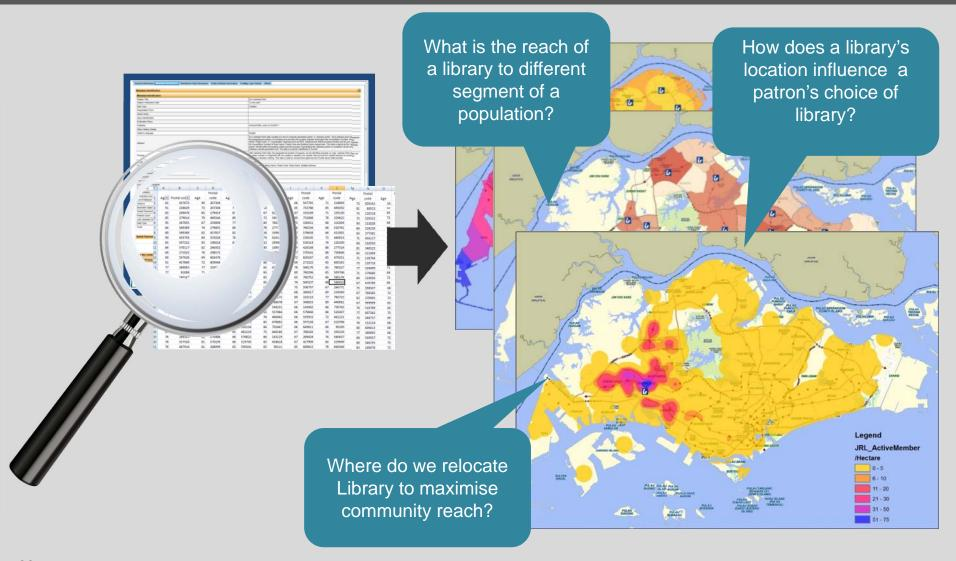
Analyse location factors influencing library usage



Location Factors

- 1. Population
- 2. Shopping Amenities
- 3. Public Transport Accessibility
- 4. No of Schools Nearby
- 5. Distance between Libraries

Uncovering new insights through a geospatial lens



Thank You!

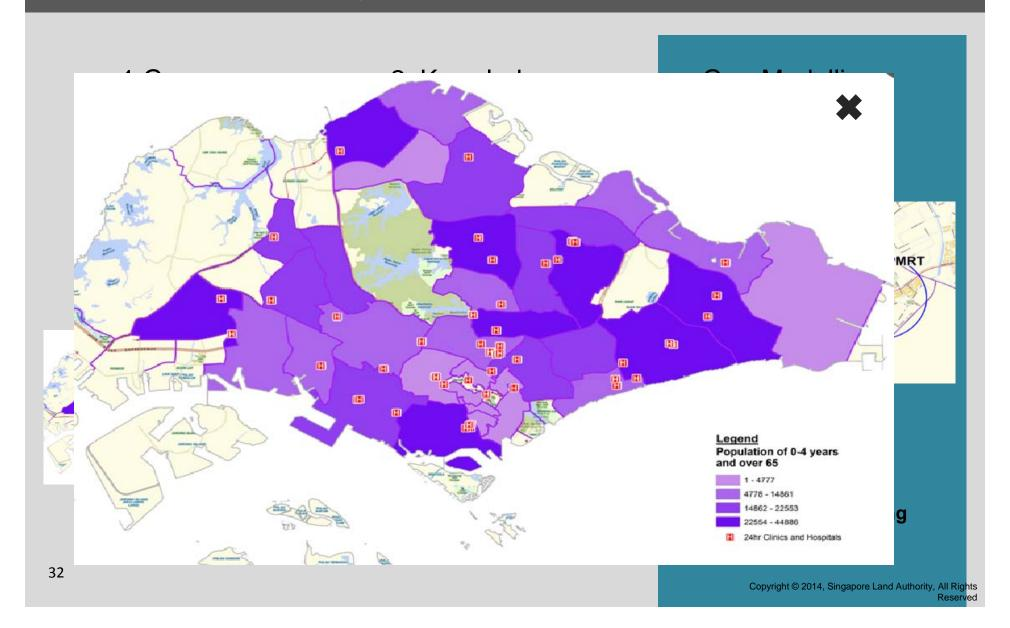
Mr Ng Siau Yong Director, Geospatial Division Singapore Land Authority ng_siau_yong@sla.gov.sg

Jonathan Goh Principal Geospatial Consultant, Geospatial Division Singapore Land Authority Jonathan_goh@sla.gov.sg

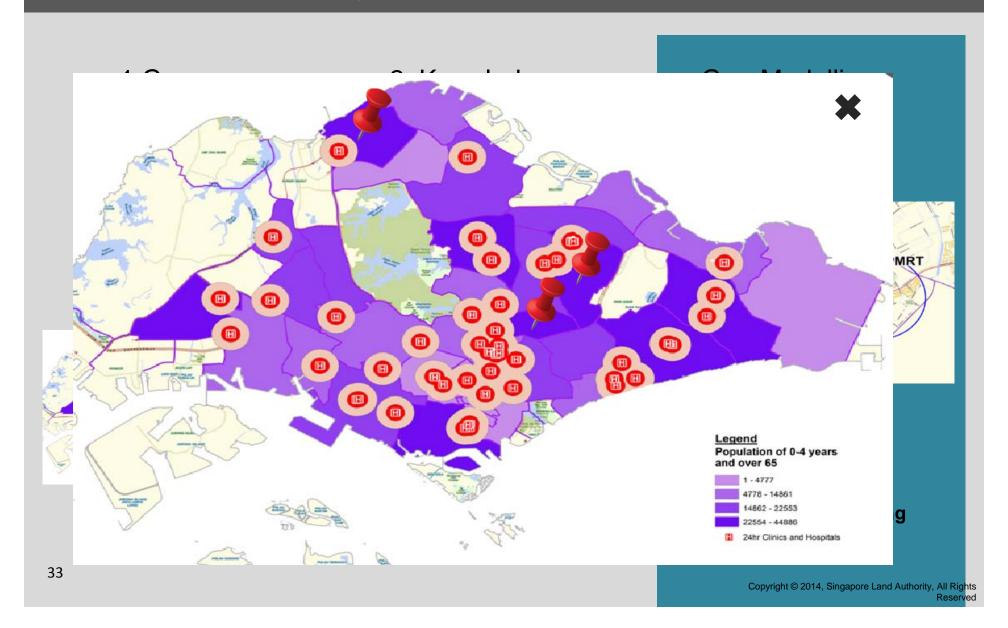
Scenario Planning



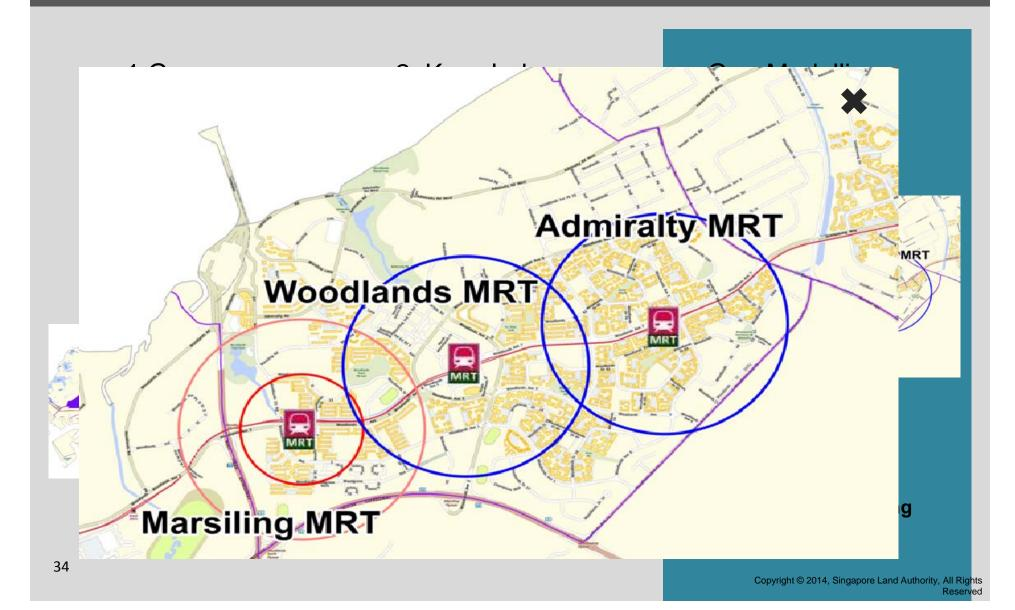
Geo-Government → Geo-Analytics Collaboration

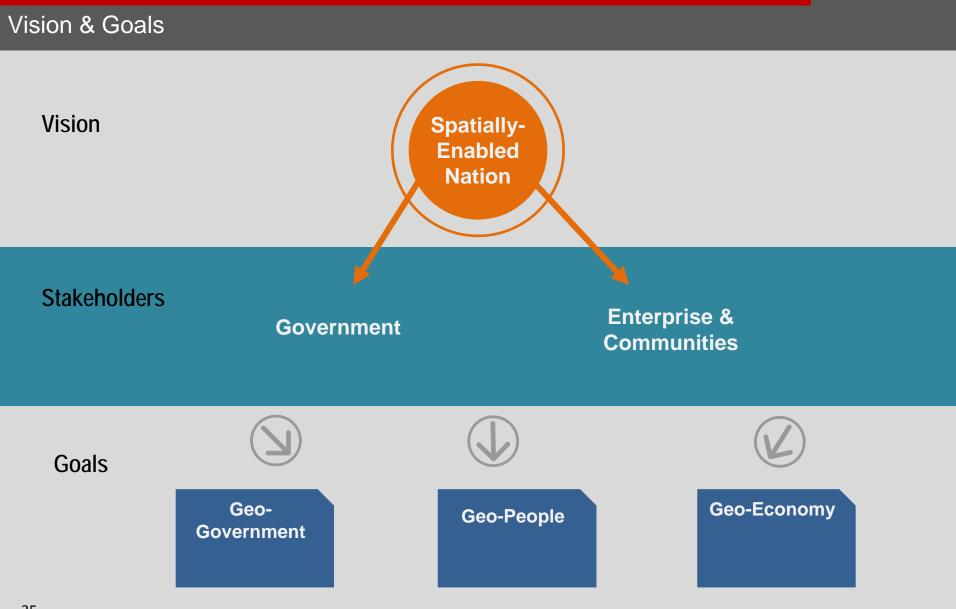


Geo-Government → Geo-Analytics Collaboration



Geo-Government → Geo-Analytics Collaboration

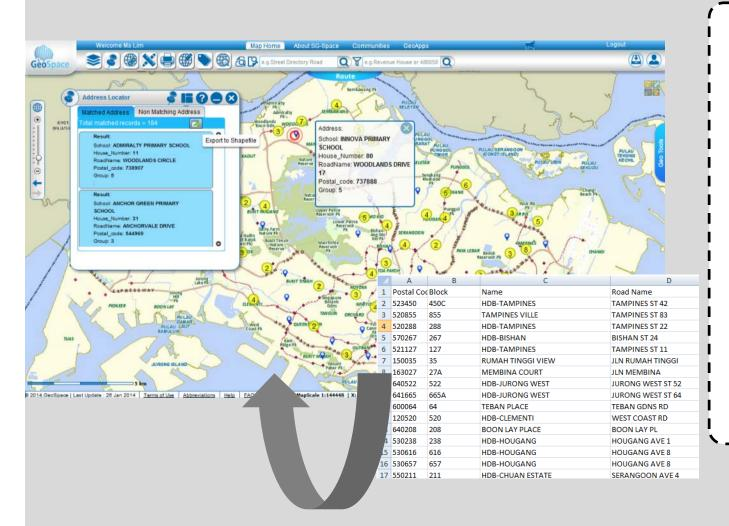






Geo-Platfoms → GeoSpace

SG • SPACE



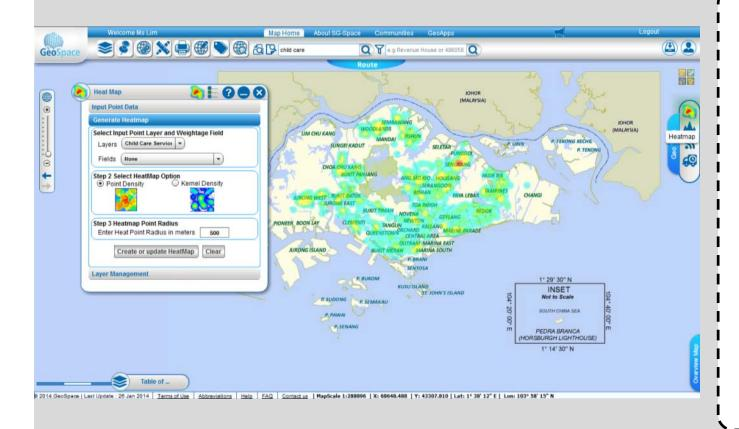
- Geocoding
- Heat Map
- Proximity Search
- Service Area





Geo-Platfoms → GeoSpace

SG • SPACE



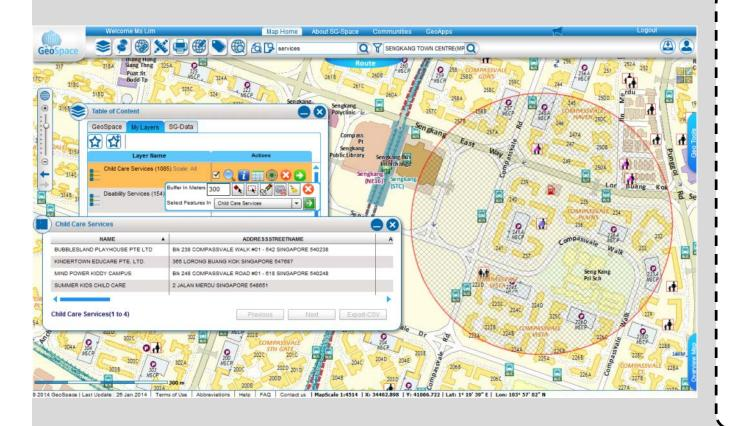
- Geocoding
- Heat Map
- Proximity Search
- Service Area





Geo-Platfoms → GeoSpace

SG • SPACE



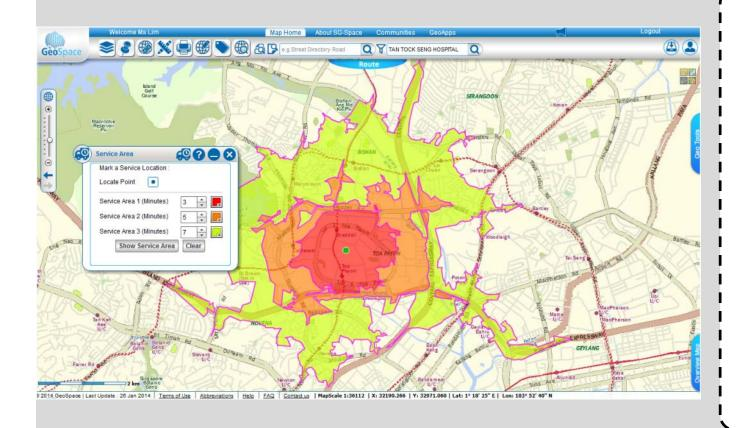
- Geocoding
- Heat Map
- Proximity Search
- Service Area





Geo-Platfoms → GeoSpace

SG • SPACE



- Geocoding
- Heat Map
- Proximity Search
- Service Area





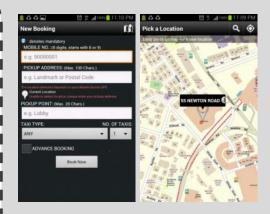
Geo-Platfoms → OneMap → Private Sector

SG • SPACE



Catalyst for Private Sector Development

- **1. Comfort Delgro Taxing Booking** Taxi Booking Application
- **2. Global Yellow Pages**Business Directory Search
- **3. Quantum Inventions Pte Ltd**Customised Real Time Navigation
- **4. ShowNearby Pte Ltd** Show Nearby Analytics

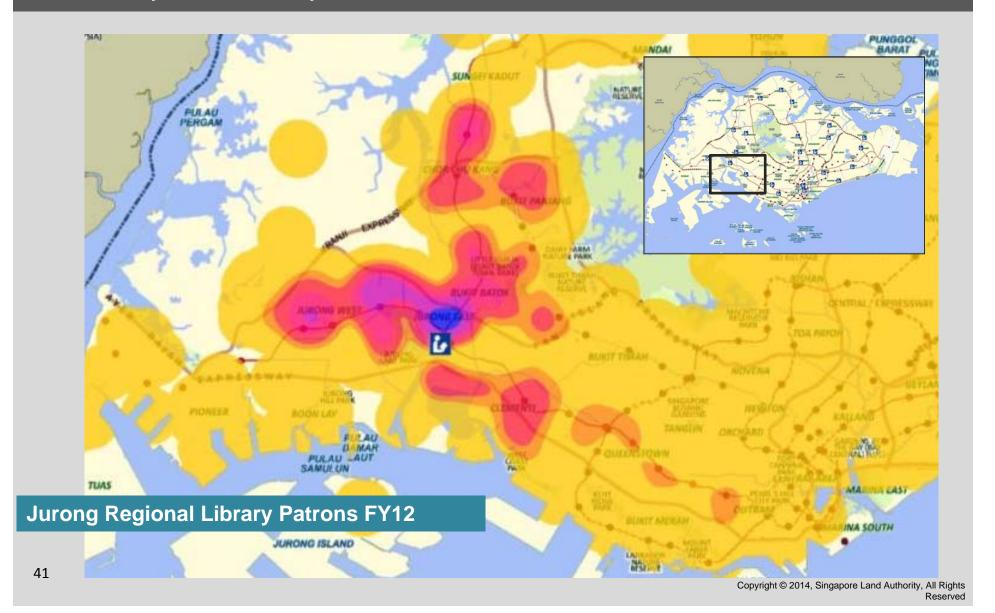








Trend Analysis on Library Patrons



Trend Analysis on Library Patrons

